Development of Wearable eBand Tracking System Stage 4 and Final Project Report

Submitted to

Nigerian Communications Commission (NCC)

By

Prof. S.B. Junaidu Department of Computer Science Ahmadu Bello University, Zaria December 21, 2021

Table of Contents

Introduction	3
Aim and objectives of the project	3
· · · ·	
• •	
• =	
• •	
•••••••••••••••••••••••••••••••••••••••	
••	
	Introduction Aim and objectives of the project Summary of Earlier Reports Project Objectives Accomplished Online Pilgrim Registration Wrist-wearable eBand Mobile eBand Reader Observations after Prototype Demonstration Cost Estimate of eBand Messages Enhancing Battery Life of eBand Project Expenses Appendix A—Updated System's Data Model Appendix B—Updated System's Sample User Interfaces Appendix C—Google Map Interfaces Appendix D—Mobile Reader's Interfaces Appendix E—Designs of the wearable eBand

1. Introduction

The proposal for this project was submitted in May 2016 and awarded on May 16, 2018. We commenced work immediately after the award. We submitted the Project Kick Off Report along with Stage One deliverables as well as request for 40% payment on August 8, 2018. However, due to lack of communication from the NCC on this payment, the project was stalled for about seven months, as we only received 10% payment on March 12, 2019. When we received a letter from NCC on February 25, 2019 informing us that the project was running behind schedule, we responded that we were awaiting release of fund based on our August 8, 2018 request. Thereafter, NCC wrote to inform us that they had made payment of the 10% and 30% into the account of our University much earlier. We then followed up, got the money and resumed the project.

We submitted Stage Three Progress Report and a request for 45% payment on August 20, 2019. There were back-and-forth observations and responses by NCC and the project team up to June 2020. Our team eventually received the 45% payment requested in the Stage Three Report in May 2021. The last communication we received from NCC was dated June 17, 2021 with reference NCC/R&D/ABU/015. In that communication, we were reminded that the Commission had disbursed the sum of $\frac{N}{5}$,945,903 (five million, nine hundred and forty-five thousand nine hundred and three naira only) being 85% of the Research Grant for the Stages 1, 2 and 3.

We submit this updated Stage Four Report as the final and project completion report and, with it, seek audience to present and demonstrate the system built. Section 2 of this report restates the aim and objectives of the project, as originally conceived. Section 3 summarizes the two earlier reports submitted to NCC. Section 4 discusses the three objectives of the project, how they were implemented and the deliverables therefrom. Section 5 presents a response to the two minor observations made during the demonstration of the prototype to visitors from NCC. Section 6 presents expenses on the project. The appendix contains some illustrative images.

2. Aim and objectives of the project

The aim of the project is to develop a wearable eBand for tracking pilgrims during the annual Hajj exercise, which, occasionally, leads to eventualities that call for such a solution. The specific objectives of the research are:

- a. Design and implement an online real-time system for capturing bio-data during registration of pilgrims and store them in a central database, which can be accessed whenever needed and from any location.
- b. Design and implement an electronic wrist band (eBand) that can be used to facilitate pilgrims' identification. Specifically, a configurable wearable eBand that contains pertinent information about the pilgrims would be worn by the pilgrims in order to easily identify or obtain the geographical positions of the persons wearing them.
- c. Design and implement an electronic wrist band reader that can read the information stored in the wrist band in order to identify the wearer.

3. Summary of Earlier Reports

Two progress reports were submitted in the course of this project. The first, Project Kick Off and Data Collection Report, was submitted on August 6, 2018. This report contained elements of Stage One deliverables on the first objective—design of a central database of pilgrims biodata (name, state, gender, height, hajj agency). We reported on the data modeling, analysis as well as data collection for the system. That report also contained review of the literature on the design considerations and communication options of the eBand with the central server. Literature review of the design options for tagging the eBand (using NFC, RFID, Barcodes or Bluetooth) to inform the cost-effective design of the reader was also presented.

The second Stage Three Progress Report, was submitted on August 20, 2019. It highlighted the percentage of work completed for the major work elements of the project including a Financial Report. It also contained:

- The data model of the application,
- Sample user interfaces implemented for the central server application,
- Sample Google Map interfaces,
- Sample interfaces for the Mobile Application reader, and
- Sample snapshots of the eBand components.

By the time of the second progress report, requirements gathering, data collection and data modeling had been completed. Interface design and implementation as well as design, construction and programming of the controller and reader had reached 60%.

At the time of writing this report, all the eleven (11) major tasks of the project, as reported in the second report, have been completed, as summarized in the next section.

4. Project Objectives Accomplished

The following sections summarize how the three objectives of the project have been accomplished and the deliverables from each objective.

4.1. Online Pilgrim Registration

Stage One of the project deliverables, Data Collection and Modeling have been accomplished and <u>reported</u> in our communication of August 6, 2018.

The conduct of *Hajj* and *Umrah* requires movement of people across and within borders; and based on the International Laws and treaties between nations, passport and visas are required for transborder movements. As such, the registration component of the project captures basic data available on the data page of a pilgrim's international passport. Other information components captured include basic medical data, next of kin, registration with a pilgrim agency and eBand identification information.

Pilgrim biodata is centrally maintained so that an intending pilgrim is issued a unique identifier. The identifier becomes the intending pilgrim's permanent identity in the system. Items of information that remain constant for a person are captured followed by other information that change from time to time. Information items that are considered changing

include next of kin, medical and passport. Others are allocation of seat for a particular *Hajj* or *Umrah* and mapping a wearable eBand to intending pilgrims. eBand mapping is done when a seat is confirmed for an intending pilgrim. It is important to note that wearable eBands are replaceable, much as they can be reused by different persons (though not within the same *Hajj* or *Umrah* year).

The system supports the following features:

- Capturing biodata during registration of pilgrims and storing them in a central database
- Configuring wearable eBands for each pilgrim after data capturing
- Configuring the eBand reader
- Resetting the eBand (for reuse purpose or any reason that necessitates resetting)
- Generating reports (e.g., list of eBands at a locality at a given time, location history of a given eBand over time, etc.)

Sample figures that show features of the system through the Web interface are shown in Appendix B.

4.2. Wrist-wearable eBand

The block diagram, circuit diagram and the final PCB design of the wearable eBand are shown, respectively, in Figures E.1, E.2 and E.3 in Appendix E. As mentioned earlier, each eBand identifies a pilgrim and periodically sends location information of the owner to the central database. An eBand also has an NFC tag that is readable by the mobile reader. Communication between the wearable-band, mobile application and the control server requires the eBand and the mobile app sending small-sized messages (pilgrim's location) to the server.

Figure E.3 of Appendix E shows that the level of integration in the final eBand design is high with a GSM/GPS module, microcontroller and other supporting components. Fabricating this design in a small space (wearable), including the battery and antenna, requires advanced PCB fabrication facility and is beyond the capacity of manufacturers that we have contacted offering low-cost production.

We spent the last few months exploring the possibility of fabricating the final eBand design in China and then Dubai and finally in Malaysia without success. To avoid further delay in the project, we resorted to building the eBand prototype by assembling off-the-shelf components.

The following are the components used to build the prototype wrist-wearable eBand:

- SIM module (Sim800l)
- GT-U7 GPS module
- Arduino Pro Microcontroller
- 3.7v battery

• TP4065 charging module

Fig. 1.1 is the SIM module (Sim800l) which is responsible for transmitting the location retrieved from the GPS module through the general packet radio service (GPRS) medium. It has a slot for a SIM card to be inserted into it in order for the device to access the internet to enable sending of locations to the server.




Fig. 1.1: Sim8001

Fig. 1.2 is the GPS module which is responsible for getting the set of geographic coordinates of the user. It retrieves the location from the satellite in NMEA format which then will be processed by the Arduino Pro Micro to separate the latitude, longitude, altitude, date etc. from the whole NMEA stream of data.



Fig. 1.2: GT-U7 GPS

The Arduino Pro Micro is the brain of the GPS tracker as it is the main component that communicates with and commands all other devices in the system. It is the device that is programmed to execute various functions of the system. Fig. 1.3 is the snapshot of the device. Fig. 1.4 shows the battery that powers the entire system and the TP4065 which is responsible for charging the battery is shown in Fig. 1.5.



Fig. 1.3: Arduino Pro Micro



Fig. 1.4: 3.7v Battery



Fig. 1.5 Tp4065 Battery Charging Module

The assembled device is programmed to retrieve NMEA data streams provided by the GPS module, parsed using the NMEA parsing library. Then the device position, comprising the exact location of the device, date, time and altitude, is extracted and sent to the designated database by the SIM module at a given interval.



Fig. 1.6: Prototype eBand

The assembled components are formed into a wearable eBand as shown in Fig. 1.6. The eBand provides the desired functionality of sending the exact location of the owner in form of longitude and latitude to the designated database at an appropriate interval (e.g., 10 seconds).

The assembled eBand prototype provides the required functionalities undertaken by the project.

4.3. Mobile eBand Reader

This section highlights the design options, functionalities, design choices and justification of some of our choices with regards to the mobile eBand reader. Some screenshots of the developed mobile eBand reader are provided in Appendix D.

Design and Development

The Mobile eBand reader has been designed to allow *Hajj* officials to easily identify and track pilgrims, and report incidences that may occur by scanning the wearable eBand on their wrist. As stated in the objective, Near Field Communication (NFC) technology was utilized for the identification of the pilgrims. To achieve this identification, NFC tags with unique identifiers were embedded in the wearable bands. The mobile eBand reader has been developed using a cross-platform framework. This was done in other to make the app readily available on all platforms (mainly Android and ios).

To use the mobile eBand reader, the *Hajj* official has to install the application from the Google or Apple app store and obtain login credentials from the agency. The official can then activate the app on the device by filling in the login credentials. It is the duty of the agency to then activate the official's device in order to access the application. This mechanism has been put in place in order to prevent unauthorized access to the mobile app. It is important to note that each official can only have the app active on a single device at a time.

An official can identify a pilgrim by simply placing the pilgrim's mobile device on the wearable eBand of the pilgrim. The mobile eBand reader will read the ID of the NFC tag embedded in the pilgrim's wearable eBand and use this ID to retrieve the pilgrim's information from the central server. The official can then perform other operations using the mobile app as described in the next section.

A mobile app has been developed as against the use of custom hardware readers because these readers largely do not have screens to make usage easy. Also, adopting such readers will mean we would have to trade off portability. The official may have to carry this custom hardware along with the mobile device to use the app. With our solution, an official does not need to carry any other additional hardware aside the mobile device.

Functionalities

The mobile eBand reader communicates with the central server via an internet connection. Therefore, a good internet connection is a prerequisite for the reader to perform its functionalities effectively. The mobile eBand reader has five major functionalities as follows:

1. Display all pilgrims on a Map

On successful login into the mobile eBand reader, an official sees a Map that displays the current location of all pilgrims in the current pilgrimage. We use an icon to display these locations on the map. From this view, an official can click on a pilgrim and a popup window will be shown with a brief information about the pilgrim on it. The official can then either dismiss the popup or choose to see the detailed information of such a pilgrim.

2. Identify a Pilgrim

This feature allows an official to identify a pilgrim by scanning the wearable eBand on their wrists. If the official knows the ID of the eBand (which we suggest should be printed somewhere on the wearable when deploying), he can also key in the ID to identify the pilgrim. On successful identification of a pilgrim, an official can see the pilgrim's basic information, track the pilgrim's previous movements, report an incidence and also send the pilgrim's current location to the server. However, for any functionality that requires the location of a pilgrim to be sent to the server, the wearable eBand must be scanned by the mobile eBand reader to achieve that.

3. Track a Pilgrim

This functionality allows an official to visualize the history of a pilgrim's movement over a period. The option is available after successfully identifying a pilgrim. The official is to supply the period over which the tracking should be done and the result is displayed on a map.

4. Report Incidences

Incidences that may require urgent attention do occur during a pilgrimage. This feature allows the *Hajj* officials to capture these incidents and send them along with the location where they occurred to the central server.

5. Send Location to Server

Sometimes, it may be desirable to explicitly send the location of a pilgrim to the server, which ideally is to be sent periodically from the wearable eBand. The feature allows an official to do so. Upon successful scanning of the wearable eBand, this option is made available.

5. Observations after Prototype Demonstration

Following our letter to NCC dated October 14, 2021 requesting for a visitation from for demonstrating capabilities of the developed prototype from the project, a team of the following three persons came on November 12, 2021 for the exercise:

- 1. Dr. Mohammed Kyari
- 2. Dr. Lawal Moriki
- 3. Mr. AbubakarDaudu

Our team successfully demonstrated the developed prototype resulting from the project during this interaction. At the end of the presentation that lasted more than one hour, two minor observations were made:

- 1. What is the estimate cost of messages sent by the eBand per day and/or per month?
- 2. How can the battery life of the eBand be enhanced?

We respond to these observations briefly in the following subsections.

5.1. Cost Estimate of eBand Messages

As mentioned earlier, an eBand identifies a pilgrim and periodically sends small-sized location information of the owner to the central database. The geographic location of a pilgrim consist of the latitude and longitude of the current location of the eBand wearer. Cost estimates of the eBand messages given below are based on the following assumptions:

- 1. The location (coordinates) is sent via GPRS.
- 2. Messages are sent at 5 minutes intervals
- 3. The size of the message is 22 Bytes.
- As of February 2021, 1Gb cost an average of N364 in Nigeria (https://www.statista.com/statistics/1181410/price-for-mobile-data-in-nigeria/) and N609 in Saudi Arabia https://www.atlasandboots.com/remote-work/countries-withthe-cheapest-internet-world/).

Based on these assumptions, 288 messages will be sent per day with an estimated daily cost of N0.00216 in Nigeria and N0.0036 in Saudi Arabia.

5.2. Enhancing Battery Life of eBand

The assembled eBand consists of a 3.7v rechargeable battery that powers the entire system and a TP4065 charging module responsible for charging the battery. This module is made for charging rechargeable lithium batteries using the constant-current/constant-voltage (CC/CV) charging method. In addition to safely charging a lithium battery the module also provides necessary protection required by lithium batteries. The module uses a very small amount of current (in the micro amps) whenever it is connected to a battery. It is fine to leave it connected to a battery for long periods, but if the plan is not to charge the battery within four months then disconnecting the module from the battery is recommended.

The charge voltage is fixed at 4.2V, and the charge current can be programmed externally with a single resistor. The TP4056 automatically terminates the charge cycle when the charge current drops to 1/10th the programmed value after the final float voltage is reached.

Based on these futures of the battery and charging module, there are ways of enhancing the battery lifetime, if the same battery and charging module are to be adopted in the production eBand. Alternatively, the production eBand may be based on a solar rechargeable battery.

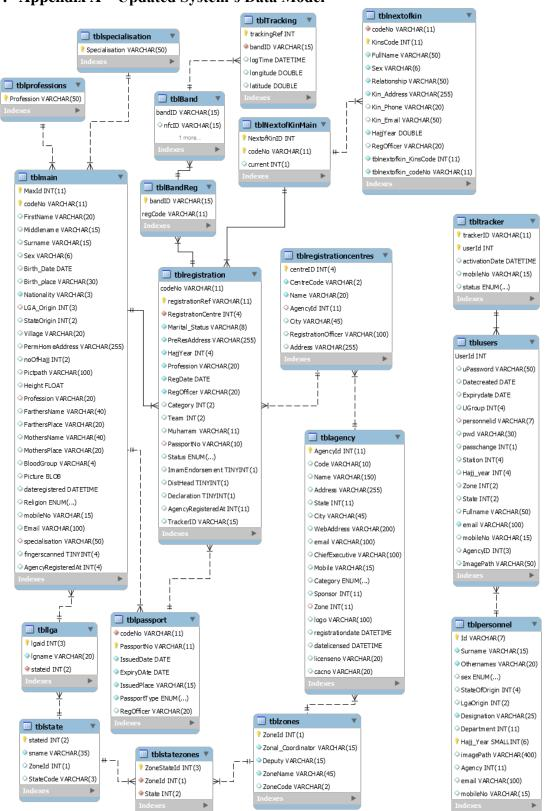
6. Project Expenses

Expenses on the project since inception include those shown in Table 1.

S/N	Item description	Quantity	Rate	Amount
	Computer Hardware and Accessories			
	Lenovo G50-80 Intel Core i5-1.9Hz (6GB,1TB HDD)			
1	15.6-Inch Windows 8.1 Laptop	5	150,000	750,000.00
2	HP 2025 LaserJet Printer	1	50,000	50,000.00
3	Additional toner cartridges	5	12,000	60,000.00
4	Internet Modem	5	5,500	27,500.00
5	External HDD (1TB)	3	15,000	45,000.00
	Computer Software			
6	One year antivirus (Norton) subscription license	5	6,000	30,000.00
7	Google Map Service	1	355,000	355,000.00
	Chip (controller and reader) components			
	First Invoice with 21 components (1,779 Saudi			
	Riyals at 93 Naira to Riyal). Please see attached			
8	invoice.	93	1,779	330,894.00
	Second Invoice with 9 components (1,622 Saudi			
	Riyals at 93 Naira to Riyal). Please see attached			
9	invoice.	93	1,622	301,692.00
10	Shipping cost (425 Saudi Riyals at 93 Naira to Riyal)	93	425	79,050.00
	Logistics			
11	Travels	1.00	355,000	355,000.00
12	Conference attendance	100,000	2	200,000.00
13	Web hosting (Cloud hosting plan with Gold support)	250,000	1	250,000.00

14	Books	250,000	1	250,000.00
15	Software testing (Beta-testing)	50,000	1	50,000.00
16	Internet access subscription @ N3,000/month	15,000	6	90,000.00
17	Stationary	1.00	120,000	120,000.00
18	Project meetings	12	11,000	132,000.00
	Research and Field Assistants			
19	Research Assistants (50,000 x 2 x 12)	100,000	9	900,000.00
20	Field Assistants (40,000*3*12)	120,000	9	1,080,000.00
	Accounting and Secretarial Services			
21	Secretary, Accountant, Driver	60,000	9	540,000.00
	Estimate for System Development			5,996,136.00

Table 1: Financial Expenses to Date.



7. Appendix A—Updated System's Data Model

Figure A.1: Simplified Data Model of the System

8. Appendix B—Updated System's Sample User Interfaces

Figures B.1 – B.7 show sample user interfaces of the eBand controller web interface.

				🕒 Login						-	٥	×
\leftarrow	\rightarrow	С	ଜ	▲ Not secure 196.220.67.57/login.php		G	Q	τô	£≡	œ	۹	
MIT												
0												
D												
0				Pligrims Registration a	nd Tracking							
2				Login								
>				Username:								
9				Password:								
				Sign in								
Ø												
Ľ				Forgot password?	lign Up							
9												
-												
۵												
•												
Ø												
7												
+												
-	Q	0	₽i	🛐 🐂 Fil 🞇 💽 Lo 😥 🕵 Ne 🍏 M 🚋 🏧 C 🎇 P	💶 06 🛃 ad 🚿 U 👔 🥚 2	27°C ^	ŗ	ê 🖷	(1)) E	9:5 ING 10/	55 AM 13/2021	23
				Figure B.1: Login Page of t						107		0

→ C 🙃 🔺 Not secure | 196.220.67.57/menu.php ९ ६ ६ 🖨 🧶 \leftarrow ... Pilgrims Regist 1 Muham MIT Agencies 👤 Pilgrims + Medicals C Registrations ٠ ed Agencie: Pilgrims Register Hajj/Umrah Registration Medical records C 0 Tracker Registrations 7 Assign Trackers to Pilgrims Employees of Hajj Agencies 9 P ø ß ø • ۵ • Ø 7 $^+$ 🖬 🔎 O 🛱 🛐 🐂 Film. 😹 💽 M... 😳 🔇 Ne... 🍏 M... 🎯 🔤 C... 🧱 P.... 💶 66... 🛃 ad... 🚿 U.... 🗞 🥚 27°C 🧄 💭 69 55 AM (10/13/2021) 🐯

Figure B.2: Main Menu of the eBand Controller

			C /	Admin Rights							-	٥	2
$ ightarrow m C$ $\widehat{ m C}$ $ m A$ Not secure $ m $ 196.220.67.57/admin_rights_list,	ohp							Q	ŵ	5⁄≡	Ē		
Pilgrims Registration Permissions Assign users to groups Add/Edit users											Muhamm	ad Shuaibu	u Uma
					Sho	w tables: al C	Order tables as in menu						
Save Reset				_									
				Add	l group	Co	opy permissions from						
<admin> <default> <guest> Agency Admin Pilgrims Officer</guest></default></admin>													
search	Add	Edit	Delete	List/View	Print/Export	Import	Admin mode						
expand all							x						
X Agencies (agencies) show pages	x	x	x	x	x	x							
Registration (5) 🔻				_									
X Registration (Registration) show pages				x									
X Intending Pilgrims (pilgrims) show pages		x	x	×	x	x							
X Passports (passports) show pages	x	X	x	x	x	x							
X Medical Records (medicals) show pages	X	X	x	x	x	X							
X Next of Kin (nextofkin_pilgrims) show pages	x	x	x	x	x	x							
Trackers (2) 💌													
X Trackers (trackers) show pages	x	x	x	x	x	x							
X Tracker Registrations (tracker_registrations) show pages	x	x	x	x	x	X							
Settings (5) 🔻													
X Personnels (personnels) show pages	x	x	x	x	x	x	x						
X Operationallevels (operationallevels) show pages	x	×	×	x	x	X							
X Designations (designations) show pages	x	x	x	x									
X Categories (categories) show pages	x	X	x	x	x	X							
Users (users) show pages													
Reports (1) 🕨													
User Status (user_status) show pages													
Unlisted tables (13)													
			-	_					-		10	03 AM	
오 이 밝 💈 🐂 태 🚼 💽 A 😳 💁 🔹	6	9.	C 🛃	P 🕎 0	📩 a 🚿	U 🔟 C	🚯 🥚 27°C	~ 🖓	2 9	⊄ 3) E	NG 10/	13/2021	Ę

Figure B.3: Admin Console of the eBand Controller

				🕒 Intending Pilgrims			—	o ×
\leftarrow	ightarrow C a $lacksquare$	Not secure 196.220	.67.57/pilgrims_list.php			Q 60 ·	ê @	
	Pilgrims Registration	Agencies Registration 🔻	Trackers 🔻 Settings 🔻 Reports 🔻	Any field V Contains V		Q \$+	L Muhamma	d Shuaibu Umar -
	1 Registration - / Intending Pil	grims -						
220		Intending Pilgrims, A	dd new		×			
	Add new Delete	Photograph	Gender *	Religion *		ê- ≣-		
C		Add files	Please select 🗸	Islam	~	~		
	Code No First	Drag files here	Blood Group	Email		NIN		
0	🖍 🗋 🗃 4634580772 Funr		Please select 🗸 🗸		2 601 :	3805 0		
2	🖍 💭 🔚 5527472225 Zain		Date of Birth *	Mobile	88071	122 0		
>	🖍 🗋 🔚 2523287773 Ayet		· · · · H		8304	0		
1	🖍 🗋 🛅 6938146969 Sum	NIN	Height *	Permanent Home Address	16502			
9	✓Q □ ₩ 3842090857 Zain			Nome Objects	7284			
	✓	Code No *	Place of Birth	🍤 🏕 🛄 🕩 Font Name ・ Size ・ 🖄 Paragraph ・ 🗐 副・ 🖉 🐽 🌵 📟 🔐	2 2232			
÷	✓Q III 483187888X Ifeor ✓Q IIII 4885622700 likhid			C ⇔ B i U U a² Δ 20 E E E E E E E	3345			
ø	✓ ○ III 4665022700 IKHIC ✓ ○ III 5252269912 Titla	Surname *	Village		9239			
ß								
U	1594485097 Chin	First Name *	Nationality *			2394 0		
۲	🖍 🗋 🔚 757250339X Fatir		Please select 🗸		53113			
	✓ Q □	Middle Name	State of Origin *		53606			
-	Image: Constraint of the second sec		Please select 🗸 🗸			2014 0		
۵	A 1 4300180480 1000 A 1 4747889493 Make		Local Government of Origin *		9228			
	2 III 1206041145 Oluv		Please select 🗸 🗸		1 7718			
-	✓Q □ iii 5034915545 Temi				0807			
\overline{W}	🖍 Q 🔲 🔠 1283618079 Mak			Save Ca	ncel 7 545 I	0459 0		
2	🖍 🗆 📰 318815173X Sekin	at Chinyere Okun	ola male 24 Islam Akunna	IVIIe U Andoni miracle.ebiere@atigbe.org *	23481224434	420 0		
	🖍 💭 📰 1849201420 Omol	ara Akunna Kayo	de male 33 Christianity Rasher	adahVille 0 Warawa algbiniode.tope@yahoo.com 0	8193746019	0		
+								
							10:	05 AM
	🔎 О 🛱 🔰	🔚 Fi 😹 💽 I	😨 🕵 1 😐 👼 🖺	📕 C 🙀 P 💶 O 🛃 a 🚿 U 🕍 C 🚷 🥚 27%		발 면 ' 등 1		3/2021 23

Figure B.4: New Pilgrim Record Form

Pilgrims Registration	gencies Regi	istration 🔻 🛛 1	frackers 🔻 👘	Settings 🕶	Reports 🔻				Any field	✓ Contains ✓	search	Q	٥.	👤 Muhamma	ad Shuaibu
↑ Registration - / Intending Pilgrin	15.*														
Search in 🕶	Add new D	lelete									121 - 140 of 3309 20 🗸 🖨 -	ill -			
NIN										Sort by		~			
		Code No	First Name	Middle Name	Surname	Gender	Age	Religion	Village	Local Government of Origin	Email	NIN			
Code No	/Q [] ii	8227155324	Wale	Tomiloba	Adewura	Female	45	Christianity	ShalewaVille	Bindawa	kyussuf@yahoo.com				
	/Q [] ii	0380886650	Efe	Titilayo	Obiageli	male	42	Christianity	ChukwuVille	Konduga	yussuf.omawunmi@mutiat.net				
	/Q 🗆 🖬	5791739443	Olaide	Esse	Isaac	Female	18	Islam	YusufVille	Guri	okayode@adewale.gov.ng				
Search	/Q 🗆 ii	5918277757	Aminu	Omawunmi	Ebubechukwu	Female	14	Islam	YusufVille	Doguwa	yakubu.adebayo@gmail.com				
	XQ 🗆 🖬	3817460430	Lola	Ikenna	Adegboye	male	41	Islam	KemiVille	Ushongo	fatima.busari@hotmail.com				
	19 🗆 🖉	0202566846	Funmilade	Chisom	David	Female	14	Christianity	OnomeVille	Jaba	chukwu.taiwo@hotmail.com				
	/Q 🗆 🖩	2130712681	Chimamanda	Tari	Oluwanisola	male	2	Christianity	OlufunmiVille	katcha	vchidinma@gmail.com				
	XQ 🗆 🖬	7731060004	Omolara	Onoriode	Sulaimon	Female	37	Islam	SekinatVille	Jere	kayode.ebiere@okunola.org				
	∕ Q □ ii	9485330766	Ifeanyichukwu	Rasheedah	Adewunmi	male	14	Christianity	IfeanyichukwuVille	Kanam	chizoba.tolulope@gmail.com				
	/Q 🗆 🖬	0556418506	Sekinat	Omolara	Obiageli	Female	50	Christianity	AdegokeVille	Ifedore	klawal@yahoo.com				
	/Q 🗆 ii	0964468832	Yusuf	Chinyere	Adeniyan	Female	20	Christianity	BanjiVille	Akpabuyo	akunna33@yahoo.com				
	<u>/</u> Q []		Chinedu	Adaugo	Ngozi	Female	14	Islam	AyindeVille	Olorunda	yusuf.emmanuel@justina.ng				
	/Q [] ii			Akande	Omowale	male		Christianity	YusufVille	Oru-West	xosuagwu@yahoo.com				
	<u>/</u> Q []			Mohammed	Peter	male		Islam	BankoleVille	Argungu	visaac@hotmail.com				
		7108313270		Funmilade	Mobolaji	Female		Christianity		Kean	asulaimon@olasunkanmi.org.ng				
	/Q [] ii			Chiamaka	David	Female		Islam	ChizobaVille	Bida	olasunkanmi.omolara@yahoo.com				
	<u> </u>			Rasheedah	Afolabi	male		Christianity		Birnin Gwari	nojeem.olumide@ebubechukwu.net	t			
	/Q [] ii			Lola	Kimberly	male		Islam	AdaugoVille	Ganjuwa	omobolaji.ayebatari@hotmail.com				
				Obioma	Ebubechukwu	Female		Islam	AminuVille	Esan-Central	danjuma.gbogboade@okonkwo.net				
	ZQ U I	3388151911	Akunna	Chinyere	Adebayo	Female	9	Islam	EfeVille	Nnewi-North	onome64@gbogboade.gov.ng				

Figure B.5: Pilgrim Search Web Interface

		🗅 Registratio	n	- o ×
\leftarrow	ightarrow C $rightarrow$ Not	secure 196.220.67.57/registration_dashboard.php		् 😘 🖆 🚇 …
	Pilgrims Registration Ao	nesie. Registration * Tracker. * Settings * Reports * Registrations, Add new Intending Pägrim *	Profession *	Q Ø - & Muhanmad Shuaibu Umar-
	Intending Rights - Advanced search NIN Equals Code No Equals Email Equals Mobile Equals Counch Reset Back to list	Zahab Mohanmad Paspot* Pase solid Add may Murial Satus* Pase solid Category* Pesse solid Category* Pesse solid Category* Residential Address Term Objects Term Objec	Add new Employment * Please select Add new Registration Officer * Please select Registration Cottre * Please select Registration Contre * Please select Haji Umrah Reference *	
C R & & & & & & & & & & & & &	Registrations 		Status *	Chaptaging 1 - 1 of 1 [Add Here] HalpUlturah Your You You
	오 이 밝 🚺	≒ Fil 💽 Re 🎲 🔇 19 🐸 M 👧 🏧 C 💶 06 🛃 a	🞻 U 📓 C 🞇 P 🚷 🥚 34°C 🔨	🐑 📴 🍘 🕼 ENG 11:56 AM 10/13/2021

Figure B.6: Registration for Hajj

	🕒 Regist	ration		- 0 ×
\leftarrow	→ C 🙃 🔺 Not secure 196.220.67.57/registration_dashboard.php			९ 🏠 🖆 🖷 🧠 …
	Pilgrims Registration Agencies Registration Trackers Settings Reports		search	Q 🌣 💄 Muhammad Shuaibu Umar 🗸
MIT OCW	↑ Registration + / Registration Dashboard +			
0	Intending Pilgrims - Advanced search	View		
D	NIN Equais V	Intending Pilgrims [2]		
0	Code No Equals V 5527472225	Photograph	Surname Mohammed	Nationality Nigeria
2	Email Equals V	Code No	First Name Zainab	State of Origin Borno
>	Mobile Equals V	5527472225	Middle Name lkenna	Local Government of Origin Gwoza
9	Search Reset Back to list		Gender Female	Village DamilareVille
			Age 21	Mobile +2348078807122
ß			Religion	Email kayode43@omolara.ng
ß			Crissianity	kayobe+ogomolara.ng
۲	Registrations Displaying 1 - 1 of 1 Add new Updata selected	Tracker Registrations		Displaying 1 - 1 of 1 Add new
2	Id Passport Marital Status Hajj Umrah Reference Profession Registration Centre Category Status	Tracker Id	Deviceid Activationdate	<u>Haji/Umrah</u> <u>Year</u>
	✓ Q □ 405 A8878374 Single 2021 Agricultural Abiodun, Busari and Pilgrim (State Confirmed Worker Mutiat Agency)	A 3642090857	3642090857 1/30/2021	hajj 2021
a di				
2				
+				ET G (m d) ENG 11:54 AM
-		ja 🧊 U 🕎 C	📷 " 📢 🥣 34°C 🔨 🛱	🖵 🤤 📾 🕼 ENG 10/13/2021 🛃

Figure B.7: Registered Pilgrim

9. Appendix C—Google Map Interfaces

Figures C.1 - C.5 show sample Google Map interfaces.

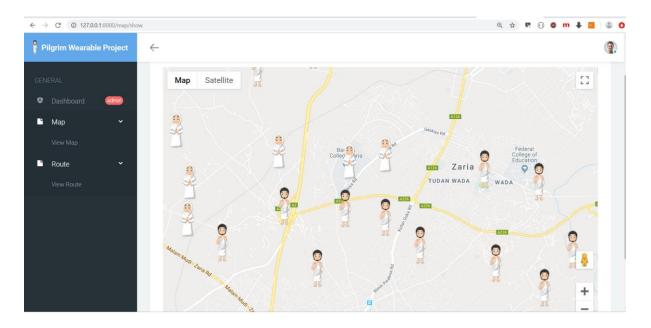


Figure C.1: Road view of Map Interface

Figure C.1 shows the Central Controller Map Interface that captures a specific area of interest with multiple location markers. A location in this context represents a coordinate of interest that depicts a pilgrim. From the map, pilgrims are marked by gender-like icons and distributed according to their current locations, as tracked and stored on the system's database. In addition, the map depicts a road view with labeled locations. An alternate view can be accessed via the menu on the top left corner of the map.

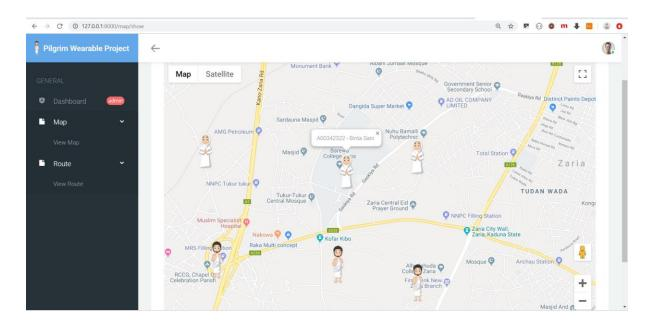


Figure C.2: Road view of map interface with profile information display

Figure C.2 shows the Central Controller Map Interface that captures a specific area of interest with multiple location markers and profile information for a selected pilgrim. A location marker in this context is a gender-like icon which, upon clicking, retrieves the basic profile information of the pilgrim, such as passport number and full name. In addition, the map can be zoomed in and out using the "+" and "– " buttons at the bottom right corner of the window.



Figure C.3: Satellite view of Map Interface

Figure C.3 illustrates a satellite view of the Map with labeled locations. An alternate view can be accessed via the menu on the top left corner of the map.



Figure C.4: Satellite view of map interface with profile information display

Figure C.4 illustrates a satellite view of the map with labeled locations and profile information display for a selected pilgrim. An alternate view can be accessed via the menu on the top left corner of the map.

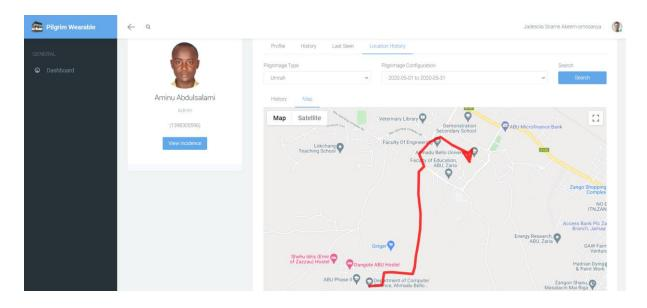


Figure C.5: Road map view with route followed from Point A to Point B

Figure C.5 shows the Central Controller Map Interface that captures the route followed by a pilgrim from Point A to Point B. The red line joins several intermediate points that exist between Point A and Point B. The arrow headed end of the red line depicts the destination point, while the other end depicts the beginning point of the route. Lastly, the route can be zoomed in and out using the "+" and "- " buttons at the bottom right corner of the window.

10. Appendix D—Mobile Reader's Interfaces

Below are some screenshots from the mobile eBand reader demonstrating some of its functionalities.

06:29		X N @ ;;	ai of 🖀	
	Pilg	grim Locat	or	
	K		K	1001
Email yourem	ail@domair	1.com		
Password				
		LOGIN		
	Ш	0	<	

Figure D.1: Login page where an authorized official logs into the app



Figure D.2: Landing page of the App that shows the official all pilgrims and their current locations

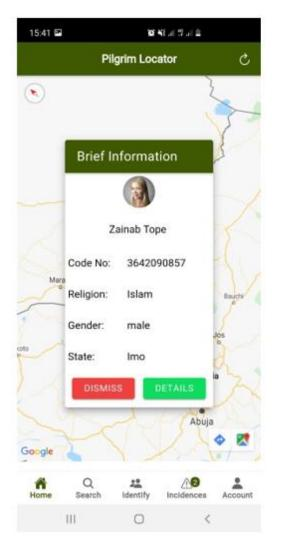


Figure D.3: Tapping on the icon of a pilgrim on the map shows a brief information of the pilgrim




Figure D.4: A pilgrim can be identified by typing the wearable ID or scanning the wearable at any point on the app.

15:42 E	Pilgrim Info	w No. 2 Build				
	Zainab Segunmaru					
0	Personal Information	÷				
1	Passport Information	÷				
۲	Next of kin Information	\rightarrow				
	Track Movement	÷				
~						
~	Report Incidence	÷				



Figure D.5: Display upon successful identification of a pilgrim

<

0

111

Figure D.6: Display of a pilgrim's personal information

15:42 🖬 🔯 🍕 🖉 🖬 🗎	15:42 5월 18 49 대 문고(음
× Passport Information	× Next of kin Information
m a m	MI ALIM
Zainab Segunmaru	Zainab Segunmaru
Pilgrim's Passport Information	Next of Kin Information
Pilgrim ID 3642090857	Name ABDULRAZAQ ALIYU
Passport Number 7322701712	Gender Female
Issue Date 2021-01-30	Relationship Son
Expiry Date 2021-01-30	Address NO. 3 ZARIA ROAD ROAD BADARAWA KADUNA.
Issue Place CherechiVille	Mobile No 08181950934
Passport Type Diplomatic	Email Address
DISMISS	DISMISS
III O <	III O <

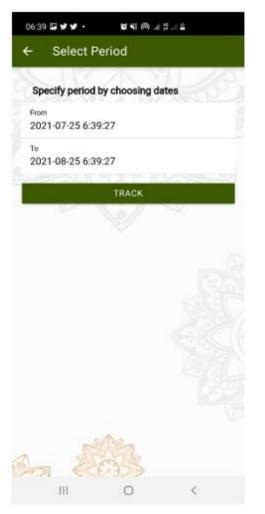
Figure D.7: Display of a pilgrim's passport information Figure D.8: Display of a pilgrim's next of kin

Figure D.8: Display of a pilgrim's next of kin information

	15:44 🖬	10 Al 나 안내 속
× Report Incidence	× Send Location	
m a m	m	
Zainab Segunmaru	Zainab Se	egunmaru
Report an Incidence	Send Location to Server	
Incidence Type	Longitude	
Incidence Description	Latitude	
Longitude	CANCEL	SEND
Latitude		
CANCEL REPORT		
III O K	III (> <

Figure D.9: Interface for reporting an incidence

Figure D.10: Interface for sending a pilgrim's current location



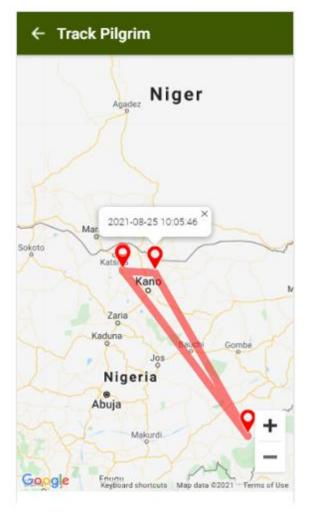


Figure D.11: Interface for tracking a pilgrim over a period of time.

Figure D.12: Map showing a pilgrim's location over a period of time

15:05	10 Ki al 21 al 4			15:05 🖻			10 KE al 12 al ≙	
۹ :	364			Report	ted Incid	dence	es	
	Adewale Omolara Onome 3661507680			Isaac Lo	la Sekinat			
	Bamisebi Sekinat Chinyere 3682897607			E	Details Date :	:: I	High Blood Press High BP 2021-08-18 11:43 11.45	
9	Chidinma Ebiowei Adeboye 163602517X		5		Latitud		7.89	
A	Muinat Ifunanya Aminat 0882113607			Isaac Lo	la Sekinat Incider Details	nce: l	766199) Low Blood Pressu Low BP	ле
P	Oladimeji Toluwani Omolara 8822240367			Date : 2021-08-09 16:5 Longitude : 11.45 Latitude : 7.89		5:47		
(d)	Salami Akande Akanni 1710368756						(<u>B</u>
	Segunmaru Tope Zainab 3642090857							
	Sulaimon Damilola Rasheedah 503664770X							
	Tella Obioma Jolayemi 3364889279					Aa		
ff Home	Q 2 Arrow Constraints Incidences	Account		f Home	Q Search	:2 Ident		Account
	III O <			1	11	C) <	

Figure D.13: Interface for searching for a pilgrim among all pilgrims.

Figure D.14: Interface showing a list of incidences reported by an official

22:29	¥8.ali #: ali 🛱	
Account		🍈 🛧
	M Mohammed Tanko tymohammed@abu.edu.ng EDIT PROFILE	
٩	Turn on/off Notifications	-
L	Dark Mode	
۲	Change Language	\rightarrow
	Edit Profile	\rightarrow
©	Change Password	\rightarrow
s.	Contact Us	\rightarrow
0	About Us	→

	LOG OUT					
A Home	Q Search	Identify		Account		
111		0	<			

Figure D.15: Hajj official account interface for managing settings and preferences.

11. Appendix E—Designs of the wearable eBand

Figures E.1, E.2 and E.3, respectively, show the block diagram, circuit diagram and the final PCB design of the wearable eBand.

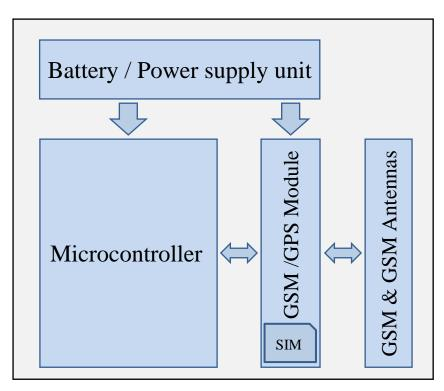


Figure E.1: Block Diagram of the eBand

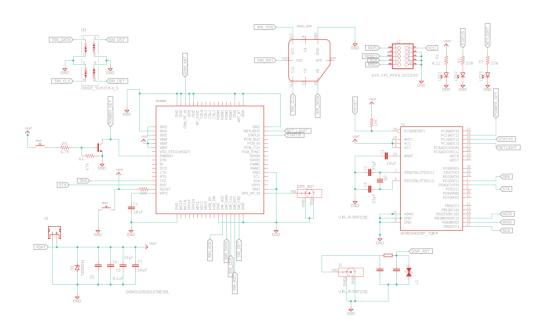



Figure E.2: Circuit Diagram of the eBand






Figure E.3: PCB Design for the eBand